

# Proba-V Mission status Sentinel-2 Mission Status

Bianca Hoersch on behalf of the Proba-V and Sentinel-2 teams

Proba-V QWG#5, Torino, 9-10 May 2017

ESA UNCLASSIFIED - For Official Use





# **PROBA-V**

#### **High-level mission status**



- 4 years in Space and counting! Congratulations to a fantastic team & QWG!
  - → Participating States approved the mission extension @Feb 2017 PB-EO
  - → Mission will be operated until 'end of funding' = some time in autumn 2019
- Spacecraft nominal & nominal US operations
- Only 1 close approach warning in the last 3 months
- > 1000 (direct) users
- MEP utilization ever increasing, including TPS
- New Web Portal released by VITO
- Upcoming events: PB-EO next week in Gent + MultiTemp 2017 in Bruges
- <u>User requirements workshop for potential Proba-V follow-up:</u> date/location tbc





## **SENTINEL-2**

#### **Sentinel-2 status**

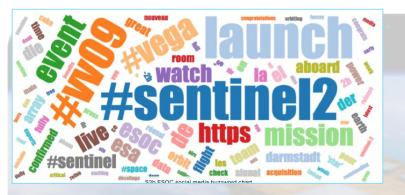


#### > Sentinel-2A nominal routine operations continue

- Systematic coverage of Europe, Greenland and Africa every 10 days (at equator). Rest of the World (due to reduced illumination at Northern latitudes): 20-day revisit till additional station (Inuvik) and/or EDRS is introduced (~summer 2017)
- First Sentinel-2 Validation Team (S2VT) and 2<sup>nd</sup> Sentinel-2 Quality Working Group meeting held in November 2016 confirming excellent performance of S2A. Product evolution recommendations being analysed.
- Improved mission planning check procedures have been introduced, based on inorbit experience, to minimise outages
- Pre-operational Level-2A 'Europe' released on 2 May 2017 via Open Access Hub (see below)
- Sentinel-2B launch 6 March 2017, IOC phase proceeding nominally

#### Sentinel-2: we have twins!





**#Sentinel2Go:** 

**15,000 messages** on Twitter, Facebook, Instagram, etc. were posted in 48 hrs and

~ **100 million people** were reached all over the world



Stories





Sentinel-2B first image sentinel-2 15 Mach 2017

ESA **OBSERVING THE EARTH** 

COPERNICUS

#### Colour vision

Introducing Sentinel-2

#### **Applications**

- Plant health
- Changing lands
- Water bodies
- Disaster mapping

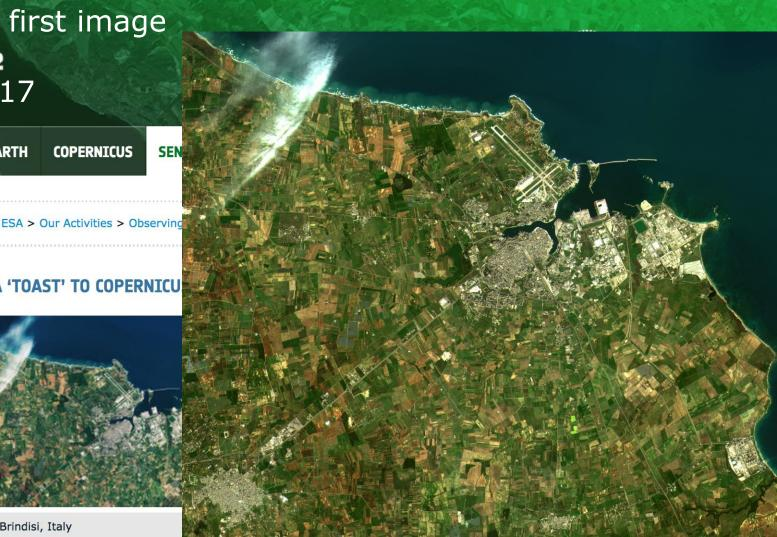
#### About the mission

- Facts and figures
- Satellite constellation
- Instrument
- About the launch

#### A 'TOAST' TO COPERNICU







## Sentinel-2A sees Etna erupt: 16 March 2017



CATANIA - La furia dell'Etna ferisce dieci persone. Un'esplosione freatica dal cratere che si è verificata stamane, mercoledì, alle 11.30 nei pressi del fronte lavico del vulcano, precisamente nella zona Belvedere, a circa 2700 metri di quota. Sul posto erano presenti alcuni turisti e una squadra di vulcanologi dell'Ingv di Catania, impegnata nei rilievi e misurazioni scientifiche.








Fillerson alla Corea del Nord: «La pazienza sta

Ghedini: «Il <u>no a Minzolini</u> è buon segno per Berlusconi»





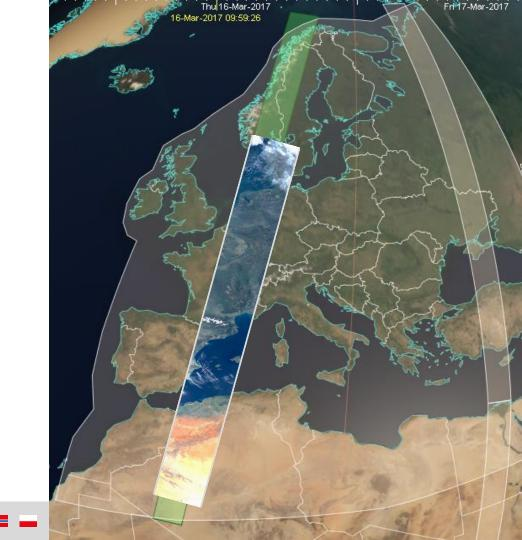
Back at hotel now after Etna explosion. Here's @NewsCamerawoman with the massive hole a lump of rock burnt through her coat. 4:35 PM - 16 Mar 2017



16 March

2017


#### Sentinel-2B - 16 Mar 2017



## Sentinel-2B

## Netherlands 16 Mar 2017





Sentinel-2B

Belgium 16 Mar 2017



S2B


Antwerp Harbour 16 Mar 2017





S2B

Brussels 16 Mar 2017





#### **Sentinel-2B status**



- All satellite functions are performing nominally.
- Several absolute calibration acquisitions were carried out with different integration times for the MSI SNR evaluation.
- About 6 hours of MSI image acquisitions were performed last week covering systematically Europe and vicarious sites for performance refinement.
- MSI decontamination 2-3 May

#### **Upcoming**

- Finalise IOC Phase activities, IOCR
- OCP Inter-Satellite Link to show the functional capability of transmitting data to ground via a GEO counter-terminal
- Reselection of defective detector element, update of GIPP/NUC
- Sample products release to QWG for assessment prior to IOCR













#### **Sentinels Data Access - Current Configuration**











Statistics: 5 April 2017





























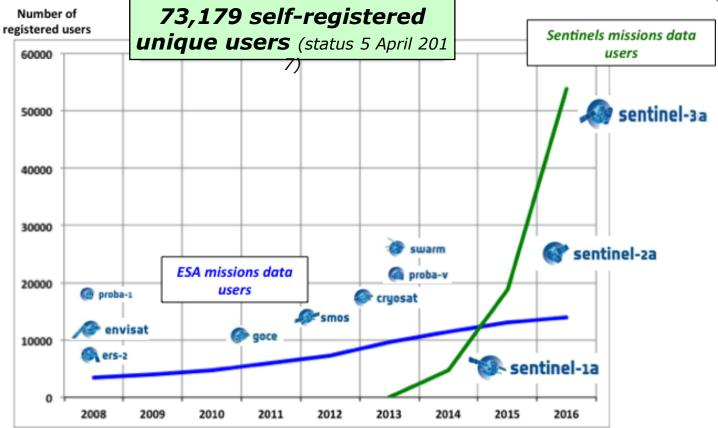
+



15

#### **Sentinels Data Access – User Registration**

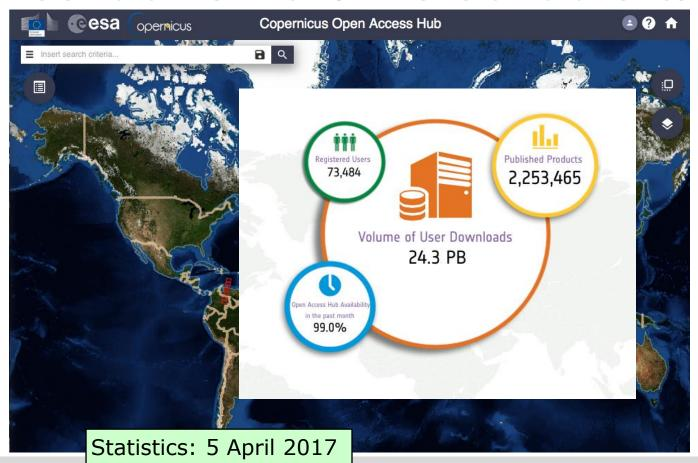




1+1

#### **Sentinels Data Distribution – Overall Statistics**





+

#### **Annual Data Access Report online**





INTRODUCTION  1 EVOLUTION OF THE DATA ACCESS SYSTEM ARCHITECTURE  1.1 SPECIFIC DATA HUB EVOLUTIONS  1.2 NETWORK EVOLUTIONS  2.1 SENTINEL.2 2.1 SENTINEL.2 2.2 SENTINEL.3 3.3 SUMMARY OF Y2016 MAJOR ACHIEVEMENTS  DATA ACCESS SERVICE GROWTH  1.1 USER TAKE-UP 1.1 USER REGISTRATIONS 1.1 COPERNICUS O'PEN ACCESS HUB USER DEMOGRAPHY 2.2 PRODUCT PUBLICATION 2.1 PUBLICATION TENDS 2.1 PUBLICATION TENDS 2.1 PUBLICATION TENDS 2.1 PUBLICATION TENDS 3.1 DOWNLOAD GROWTH 3.1 DOWNLOAD GROWTH 3.1 DOWNLOAD TRENDS 3.2 FRESHIN SOLD PRODUCTS 3.1 COPERNICUS MARINE ENVIRONMENT MONITORING SERVICE (CMEMS) DEDICATED ACCESS TUB USER ACTIVITY  1.1 ACTIVE USERS 2. USER ACTIVITY 1.1 ACTIVE USERS 2. USER DOWNLOADS PROFILE 2.1 EFFECTIVE BANDWIDTH 3.3 COPERNICUS O'PEN ACCESS HUB USER FOCUS 3.1 MONTHLY ACTIVE USERS 3.1 ACTIVE USERS 3.1 ACTIVE USERS 3.1 ACTIVE USERS 4.1 ACTIVE USERS 5.1 ACTIVE USERS 5.1 ACTIVE USERS 5.1 ACTIVE USERS 5.1 ACTIVE USERS 6.1 ACTIVE USER	CONTENITO	
1. EVOLUTION OF THE DATA ACCESS SYSTEM ARCHITECTURE  1.1 SPECIFIC DATA HUB EVOLUTIONS 2. MAIN MISSION DEVELOPMENTS 2.1 SENTINEL.1 2.1 SENTINEL.2 2.2 SENTINEL.2 3. SUMMARY OF Y2016 MAJOR ACHIEVEMENTS 4. DATA ACCESS SERVICE GROWTH 5. DATA ACCESS SERVICE GROWTH 6. USER REGISTRATIONS 6. DATA MALES SERVICE GROWTH 7. USER TAKE-UP 7. USER REGISTRATIONS 7. PRODUCT PUBLICATION 7. PRODUCT DOWNLOADS 7. PUBLICATION TENDS 7. PUBLICATION TENDS 7. PRODUCT DOWNLOAD S 7. POOWNLOAD GROWTH 7. DOWNLOAD GROWTH 7. DOWNLOAD TRENDS 7. PRODUCT DOWNLOADS 7. PRODUCT DOWNLOADS 7. PRODUCT SOUTH PRODUCTS 7. PRODUCT SUMPRIOR SERVICE (CMEMS) DEDICATED ACCIONT 29 7. USER ACTIVITY 7. ACTIVE USERS 7. USER DOWNLOADS PROFILE 7. EFFECTIVE BANDWIDTH 7. COPERNICUS OPEN ACCESS HUB USER FOCUS 7. MONTHLY ACTIVE USERS 7. ACTIVE USERS 7. ACTIVE USERS 7. ACTIVE USERS	→ CONTENTS	
1.1 SPECIFIC DATA HUB EVOLUTIONS 1.1 SPECIFIC DATA HUB EVOLUTIONS 1.2 MAIN MISSION DEVELOPMENTS 2.1 SENTINEL-1 2.1 SENTINEL-1 2.2 SENTINEL-2 2.2 SENTINEL-3 3 SUMMARY OF Y2016 MAJOR ACHIEVEMENTS  DATA ACCESS SERVICE GROWTH  1.1 USER TAKE-UP 1.1 USER TAKE-UP 1.1 LOSER REGISTRATIONS 1.1 COPERNICUS OPEN ACCESS HUB USER DEMOGRAPHY 2.2 PRODUCT PUBLICATION 2.1 PUBLICATION GROWTH 2.1 PUBLICATION TENDS 2.1 PUBLICATION TENDS 2.1 PUBLICATION TENDS 3.1 DOWNLOAD GROWTH 3.1 DOWNLOAD GROWTH 3.1 DOWNLOAD TRENDS 3.2 FRESHN SOLD PRODUCTS 3.1 COPERNICUS MARINE ENVIRONMENT MONITORING SERVICE (CMEMS) DEDICATED ACCIDIT 29  USER ACTIVITY 1.1 ACTIVE USERS 2. USER DOWNLOADS PROFILE 2.1 EFFECTIVE BANOWIDTH 3.3 COPERNICUS OPEN ACCESS HUB USER FOCUS 3.1 MONTHLY ACTIVE USERS 3.1 ACTIVE USERS 3.1 ACTIVE USERS	1. INTRODUCTION	
1.2 NETWORK EVOLUTIONS 2. MAIN MISSION DEVELOPMENTS 2. MAIN MISSION DEVELOPMENTS 2.1 SENTINEL: 2 2. SENTINEL: 2 2. SENTINEL: 3 3. SUMMARY OF Y2016 MAJOR ACHIEVEMENTS  DATA ACCESS SERVICE GROWTH  1. USER TAKE-UP 1.1 USER REGISTRATIONS 1.1 COPERNICUS OPEN ACCESS HUB USER DEMOGRAPHY 2.P PRODUCT PUBLICATION 2.P PRODUCT PUBLICATION 2.P PUBLICATION FROWTH 2.2 PUBLICATION TENDS 2.1 PUBLICATION TENDS 2.1 PUBLICATION TENDS 3.1 DOWNLOAD RENDS 3.2 FRESH VS OLD PRODUCTS 3.1 DOWNLOAD TENDS 3.2 FRESH VS OLD PRODUCTS 3.1 COPERNICUS MARINE ENVIRONMENT MONITORING SERVICE (CMEMS) DEDICATED ACCIONT 3.1 COVER DOWNLOADS PROFILE 4. EFFECTIVE BANDWIDTH 3. COPERNICUS OPEN ACCESS HUB USER FOCUS 3.1 MONTHLY ACTIVE USERS 3.1 ACTIVE USERS	1.1 EVOLUTION OF THE DATA ACCESS SYSTEM ARCHITECTURE	
2. MAIN MISSION DEVELOPMENTS 2.1 SENTINEL.1 2.1 SENTINEL.2 2.2 SENTINEL.2 2.2 SENTINEL.3 3. SUMMARY OF Y2016 MAJOR ACHIEVEMENTS 4. DATA ACCESS SERVICE GROWTH 1.1 USER TAKE-UP 1.1 USER REGISTRATIONS 1.1 COPERNICUS OPEN ACCESS HUB USER DEMOGRAPHY 2.2 PRODUCT PUBLICATION 2.1 PUBLICATION TENDS 2.1 PUBLICATION TENDS 2.1 PUBLICATION TENDS 3.1 DOWNLOAD TRENDS 3.1 DOWNLOAD GROWTH 3.1 DOWNLOAD TRENDS 3.2 FRESH VS CLUP PRODUCTS 3.3 PRODUCT TO DOWNLOADS 3.1 DOWNLOAD TRENDS 3.2 FRESH VS CLUP PRODUCTS 3.1 COPERNICUS MARINE ENVIRONMENT MONITORING SERVICE (CMEMS) DEDICATED ACCIONT 2.9 4. USER ACTIVITY 1.1 ACTIVE USERS 2. USER DOWNLOADS PROFILE 2.1 EFFECTIVE BANDWIDTH 3.3 COPERNICUS OPEN ACCESS HUB USER FOCUS 3.1 MONTHLY ACTIVE USERS 3.1 ACTIVE USERS 3.1 ACTIVE USERS 3.1 ACTIVE USERS 3.1 ACTIVE USERS	1.1.1 SPECIFIC DATA HUB EVOLUTIONS	
2.1 SENTINEL-1 2.1 SENTINEL-2 2.2 SENTINEL-3 3.3 SUMMARY OF Y2016 MAJOR ACHIEVEMENTS  DATA ACCESS SERVICE GROWTH  1.1 USER TAKE-UP 1.1 USER REGISTRATIONS 1.1 COPERNICUS OPEN ACCESS HUB USER DEMOGRAPHY 2.2 PRODUCT PUBLICATION 2.1 PUBLICATION TENDS 2.1 PUBLICATION TENDS 2.1 PUBLICATION TENDS 3.1 PODUCT DOWNLOADS 3.1 DOWNLOAD GROWTH 3.1 DOWNLOAD GROWTH 3.1 DOWNLOAD RENDS 3.2 FRESH SO LOP PRODUCTS 3.1 COPERNICUS MARINE ENVIRONMENT MONITORING SERVICE (CMEMS) DEDICATED ACCUMINT 29  USER ACTIVITY 1.1 ACTIVE USERS 2. USER DOWNLOADS PROFILE 2.1 EFFECTIVE BANDWIDTH 3.3 COPERNICUS OPEN ACCESS HUB USER FOCUS 3.1 MONTHLY ACTIVE USERS 3.1 ACTIVE USERS	1.1.2 NETWORK EVOLUTIONS	
2.1 SENTINEL-2 2.2 SENTINEL-3 3.3 SUMMARY OF Y2016 MAJOR ACHIEVEMENTS  DATA ACCESS SERVICE GROWTH  1.1 USER TAKE-UP 1.1 USER REGISTRATIONS 1.1 COPERNICUS OPEN ACCESS HUB USER DEMOGRAPHY 2.2 PRODUCT PUBLICATION 2.1 PUBLICATION GROWTH 2.2 PUBLICATION TRENDS 2.1 PUBLICATION TERNDS 2.1 PUBLICATION TERNDS 3.1 DOWNLOAD GROWTH 3.1 DOWNLOAD GROWTH 3.1 DOWNLOAD GROWTH 3.1 DOWNLOAD TRENDS 3.2 FRESH VS OLD PRODUCTS 3.2 FRESH VS OLD PRODUCTS 3.1 COPERNICUS MARINE ENVIRONMENT MONITORING SERVICE (CMEMS) DEDICATED ACC DINT 29  USER ACTIVITY 1.1 ACTIVE USERS 2. USER DOWNLOADS PROFILE 2.1 EFFECTIVE BANDWIDTH 3.3 COPERNICUS OPEN ACCESS HUB USER FOCUS 3.1 MONTHLY ACTIVE USERS 3.1 ACTIVE USERS 3.1 ACTIVE USERS 4.1 ACTIVE USERS 5.1 ACTIVE USERS 5.1 ACTIVE USERS 5.1 ACTIVE USERS 6.1 ACTIVE USERS	1.2 MAIN MISSION DEVELOPMENTS	
2.2 SENTINEL 3 3 SUMMARY OF Y2016 MAJOR ACHIEVEMENTS . DATA ACCESS SERVICE GROWTH .1 USER TAKE-UP 1.1 USER REGISTRATIONS 1.1 COPERNICUS O'PEN ACCESS HUB USER DEMOGRAPHY 2.2 PRODUCT PUBLICATION 2.1 PUBLICATION TENDS 2.1 PUBLICATION TENDS 2.1 PUBLICATION TENDS 3.1 PODWILOAD GROWTH 3.1 DOWNLOAD GROWTH 3.1 DOWNLOAD GROWTH 3.2 PRESHING SULPRODUCTS 3.1 COPERNICUS MARINE ENVIRONMENT MONITORING SERVICE (CMEMS) DEDICATED ACCUMENT 2.9 USER ACTIVITY 1.1 ACTIVE USERS 2. USER DOWNLOADS PROFILE 2.1 EFFECTIVE BANDWIDTH 3.3 COPERNICUS O'PEN ACCESS HUB USER FOCUS 3.1 MONTHLY ACTIVE USERS 3.1 ACTIVE USERS SPER CONTINENT AND COUNTRY	1.2.1 SENTINEL-1	
3. SUMMARY OF Y2016 MAJOR ACHIEVEMENTS  DATA ACCESS SERVICE GROWTH  1. USER TAKE-UP  1.1 USER REGISTRATIONS  1.1 COPERNICUS OPEN ACCESS HUB USER DEMOGRAPHY  2. PRODUCT PUBLICATION  2.1 PUBLICATION GROWTH  2.2 PUBLICATION DETAILS  3. PRODUCT DOWNLOADS  3.1 DOWNLOAD GROWTH  3.1 DOWNLOAD REWORT  3.2 FRESH VS OLD PRODUCTS  3.1 COPERNICUS MARINE ENVIRONMENT MONITORING SERVICE (CMEMS) DEDICATED ACCIDINT 29  4. USER ACTIVITY  1. ACTIVE USERS  2. USER DOWNLOADS PROFILE  2. EFFECTIVE BANDWIDTH  3. COPERNICUS OPEN ACCESS HUB USER FOCUS  3.1 MONTHLY ACTIVEUSERS  3.1 ACTIVE USERS  4. ACTIVE USERS  4. ACTIVE USERS  5. ACTIVE USERS  5. ACTIVE USERS  6. ACTIVEUSERS  6. ACTIVEUSERS  7. ACTIVEUSERS  7. ACTIVEUSERS  8. ACTIVEUSERS  8. ACTIVEUSERS  9. ACTIVEUSERS  9. ACTIVEUSERS  9. ACTIVEUSERS  9. ACTIVEUSERS	1.2.1 SENTINEL-2	
DATA ACCESS SERVICE GROWTH  1. USER TAKE-UP  1.1 USER TAKE-UP  1.1 USER REGISTRATIONS  1.1 COPPERNICUS OPEN ACCESS HUB USER DEMOGRAPHY  2.2 PRODUCT PUBLICATION  2.1 PUBLICATION TENDS  2.1 PUBLICATION TENDS  2.1 PUBLICATION TENDS  3.1 DOWNLOAD GROWTH  3.1 DOWNLOAD GROWTH  3.2 FRESHYS DOUPRIODUCTS  3.1 COPERNICUS MARINE ENVIRONMENT MONITORING SERVICE (CMEMS) DEDICATED ACCIONT  2.1 USER ACTIVITY  1.1 ACTIVE USERS  2. USER DOWNLOADS PROFILE  2.1 EFFECTIVE BANDWIDTH  3.3 COPERNICUS OPEN ACCESS HUB USER FOCUS  3.1 MONTHLY ACTIVE USERS  3.1 ACTIVE USERS  3.1 ACTIVE USERS  3.1 ACTIVE USERS  3.1 ACTIVE USERS		
1.1 USER TAKE-UP 1.1 USER REGISTRATIONS 1.1 COPPERNICUS OPEN ACCESS HUB USER DEMOGRAPHY 2. PRODUCT PUBLICATION 2.1 PUBLICATION TENDS 2.1 PUBLICATION TENDS 2.1 PUBLICATION TENDS 3.1 DOWNLOAD GROWTH 3.1 DOWNLOAD GROWTH 3.1 DOWNLOAD GROWTH 3.1 DOWNLOAD TRENDS 3.2 FRESH VS CLUP PRODUCTS 3.1 COPPERNICUS MARINE ENVIRONMENT MONITORING SERVICE (CMEMS) DEDICATED ACCIONT 2. USER ACTIVITY 1. ACTIVE USERS 2. USER DOWNLOADS PROFILE 2.1 EFFECTIVE BANDWIDTH 3.3 COPPERNICUS OPEN ACCESS HUB USER FOCUS 3.1 MONTHLY ACTIVE USERS 3.1 ACTIVE USERS	1.3 SUMMARY OF Y2016 MAJOR ACHIEVEMENTS	
1.1 LISER REGISTRATIONS 1.1 COPERNICUS OPEN ACCESS HUB USER DEMOGRAPHY 2.2 PRODUCT PUBLICATION 2.1 PUBLICATION GROWTH 2.1 PUBLICATION TENDS 2.1 PUBLICATION TENDS 3.1 POOLET DOWNLOADS 3.1 DOWNLOAD GROWTH 3.1 DOWNLOAD GROWTH 3.1 DOWNLOAD TRENDS 3.2 FRESHN SOLD PRODUCTS 3.1 COPERNICUS MARINE ENVIRONMENT MONITORING SERVICE (CMEMS) DEDICATED ACCIDITE 3.1 COPERNICUS MARINE ENVIRONMENT MONITORING SERVICE (CMEMS) DEDICATED ACCIDITE 4.1 ACTIVE USERS 2. USER ACTIVITY 1.1 ACTIVE USERS 2. USER DOWNLOADS PROFILE 2.1 EFFECTIVE BANDWIDTH 3.3 COPERNICUS OPEN ACCESS HUB USER FOCUS 3.1 MONTHLY ACTIVE USERS 3.1 ACTIVE USERS 3.1 ACTIVE USERS 3.1 ACTIVE USERS BY ER CONTINENT AND COUNTRY	2. DATA ACCESS SERVICE GROWTH	
1.1 COPERNICUS OPEN ACCESS HUB USER DEMOGRAPHY PRODUCT PUBLICATION 1 PUBLICATION GROWTH 2.2 PUBLICATION TERNOS 2.1 PUBLICATION TERNOS 3.3 PRODUCT DOWNLOADS 3.1 DOWNLOAD GROWTH 3.1 DOWNLOAD TRENOS 3.2 FRESH VS OLD PRODUCTS 3.2 FRESH VS OLD PRODUCTS 3.1 COPERNICUS MARINE ENVIRONMENT MONITORING SERVICE (CMEMS) DEDICATED ACCIONT 2.9  USER ACTIVITY 1.1 ACTIVE USERS 2. USER DOWNLOADS PROFILE 1. EFFECTIVE BANDWIDTH 3. COPERNICUS OPEN ACCESS HUB USER FOCUS 3.1 MONTHLY ACTIVE USERS 3.1 ACTIVE USERS PER CONTINENT AND COUNTRY	2.1 USER TAKE-UP	
2. PRODUCT PUBLICATION 2.1 PUBLICATION GROWTH 2.2 PUBLICATION TENDS 2.1 PUBLICATION TENDS 2.1 PUBLICATION TENDS 3.1 DOWNLOAD GROWTH 3.1 DOWNLOAD GROWTH 3.1 DOWNLOAD TENDS 3.2 FRESH VS CLO PRODUCTS 3.1 COPERNICUS MARINE ENVIRONMENT MONITORING SERVICE (CMEMS) DEDICATED ACC DINT 29  3.1 TOWNLOAD SERVICE SERVICE (CMEMS) DEDICATED ACC DINT 29  4. USER ACTIVITY 4. ACTIVE USERS 5. USER DOWNLOADS PROFILE 6.1 EFFECTIVE BANDWIDTH 6.3 COPERNICUS OPEN ACCESS HUB USER FOCUS 6.1 MONTHLY ACTIVE USERS 6.3 ACTIVE USERS 7.3 ACTIVE USERS 8.3 ACTIVE USERS 8.3 ACTIVE USERS 8.3 ACTIVE USERS 9.4 ACTIVE USERS 9.5 ACTIVE USERS PER CONTINENT AND COUNTRY	2.1.1 USER REGISTRATIONS	
2.1 PUBLICATION GROWTH 2.2 PUBLICATION TERNOS 2.1 PUBLICATION TERNOS 3.1 PRODUCT DOWNLOAD 3.1 DOWNLOAD GROWTH 3.1 DOWNLOAD GROWTH 3.1 DOWNLOAD TRENOS 3.2 FRESH VS OLD PRODUCTS 3.1 COPERNICUS MARINE ENVIRONMENT MONITORING SERVICE (CMEMS) DEDICATED ACCOINT 29  USER ACTIVITY 1.1 ACTIVE USERS 2. USER DOWNLOADS PROFILE 2.1 EFFECTIVE BANDWIDTH 3. COPERNICUS OPEN ACCESS HUB USER FOCUS 3.1 MONTHLY ACTIVE USERS 3.1 ACTIVE USERS PER CONTINENT AND COUNTRY	2.1.1 COPERNICUS OPEN ACCESS HUB USER DEMOGRAPHY	
2.2 PUBLICATION TERNOS 2.1 PUBLICATION DETAILS 3.3 PRODUCT DOWNLOADS 3.1 DOWNLOAD GROWTH 3.1 DOWNLOAD TRENDS 3.2 FRESH VS OLD PRODUCTS 3.2 FRESH VS OLD PRODUCTS 3.1 COPERNICUS MARINE ENVIRONMENT MONITORING SERVICE (CMEMS) DEDICATED ACCIONATE 3.1 COPERNICUS MARINE ENVIRONMENT MONITORING SERVICE (CMEMS) DEDICATED ACCIONATE 3.1 ACTIVE USERS 3.1 MONTHLY ACTIVE USERS 3.1 MONTHLY ACTIVE USERS 3.1 ACTIVE USERS PER CONTINENT AND COUNTRY		
2.1 PUBLICATION DETAILS 3.1 PODUCT DOWNLOADS 3.1 DOWNLOAD GROWTH 3.1 DOWNLOAD TRENDS 3.2 FRESH SO LOP PRODUCTS 3.1 COPERNICUS MARINE ENVIRONMENT MONITORING SERVICE (CMEMS) DEDICATED ACCOUNT 29  1.1 ACTIVE USERS 2. USER ACTIVITY 1.1 ACTIVE USERS 2. USER DOWNLOADS PROFILE 2.1 EFFECTIVE BANDWIDTH 3.3 COPERNICUS OPEN ACCESS HUB USER FOCUS 3.1 MONTHLY ACTIVE USERS 3.1 ACTIVE USERS 3.1 ACTIVE USERS 3.1 ACTIVE USERS		
3. PRODUCT DOWNLOADS 3.1 DOWNLOAD GROWTH 3.1 DOWNLOAD TRENDS 3.2 FRESH VS OLD PRODUCTS 3.1 COPERNICUS MARINE ENVIRONMENT MONITORING SERVICE (CMEMS) DEDICATED ACCIONT 29  USER ACTIVITY 1.1 ACTIVE USERS 2. USER DOWNLOADS PROFILE 2.1 EFFECTURE BANDWIDTH 3. COPERNICUS OPEN ACCESS HUB USER FOCUS 3.1 MONTHLY ACTIVE USERS 3.1 ACTIVE USERS PER CONTINENT AND COUNTRY		
3.1 DOWNLOAD GROWTH 3.3.1 DOWNLOAD TROUDS 3.2 FRESH SO LOP PRODUCTS 3.1 COPERNICUS MARINE ENVIRONMENT MONITORING SERVICE (CMEMS) DEDICATED ACC 3.1 COPERNICUS MARINE ENVIRONMENT MONITORING SERVICE (CMEMS) DEDICATED ACC 3.1 ACTIVE USERS 2. USER ACTIVITY 3.1 ACTIVE USERS 3.1 MONTHLY ACTIVE USERS 3.1 MONTHLY ACTIVE USERS 3.1 ACTIVE USERS 3.1 ACTIVE USERS		
3.1 DOWNLOAD TRENDS 3.2 FRESH VS OLD PRODUCTS 3.1 COPERNICUS MARINE ENVIRONMENT MONITORING SERVICE (CMEMS) DEDICATED ACC DINT 29  USER ACTIVITY 1.1 ACTIVE USERS 2. USER DOWNLOADS PROFILE 2.1 EFFECTIVE BANDWIDTH 3. COPERNICUS OPEN ACCESS HUB USER FOCUS 3.1 MONTHLY ACTIVE USERS 3.1 ACTIVE USERS PER CONTINENT AND COUNTRY		
3.2 FRESH VS OLD PRODUCTS 3.1 COPERNICUS MARINE ENVIRONMENT MONITORING SERVICE (CMEMS) DEDICATED ACC DIFF. 3.1 VESER ACTIVITY 4.1 ACTIVE USERS 5.2 USER DOWNLOADS PROFILE 6.1 EFFECTIVE BANDWIDTH 6.3 COPERNICUS O'PEN ACCESS HUB USER FOCUS 6.3.1 MONTHLY ACTIVE USERS 6.3.1 ACTIVE USERS PER CONTINENT AND COUNTRY		
3.1 COPERNICUS MARINE ENVIRONMENT MONITORING SERVICE (CMEMS) DEDICATED ACC DINT 29  . USER ACTIVITY  .1 ACTIVE USERS .2.1 EFFECTIVE BANDWIDTH .3 COPERNICUS OPEN ACCESS HUB USER FOCUS 3.1 MONTHLY ACTIVE USERS .3.1 ACTIVE USERS PER CONTINENT AND COUNTRY		
USER ACTIVITY  1.1 ACTIVE USERS 2. USER DOWNLOADS PROFILE 2.1 EFFECTIVE BANDWIDTH 3. COPERNICUS OPEN ACCESS HUB USER FOCUS 3.1 MONTHLY ACTIVE USERS 3.1 ACTIVE USERS PER CONTINENT AND COUNTRY		DICATED ACCES
.1 ACTIVE USERS 2. USER DOWNLOADS PROFILE 2.1 EFFECTIVE BANDWIDTH 3. COPERNICUS OPEN ACCESS HUB USER FOCUS 3.1 MONTHLY ACTIVE USERS 3.1 ACTIVE USERS PER CONTINENT AND COUNTRY	POINT 29	DICATED ACCES
.1 ACTIVE USERS 2. USER DOWNLOADS PROFILE 2.1 EFFECTIVE BANDWIDTH 3. COPERNICUS OPEN ACCESS HUB USER FOCUS 3.1 MONTHLY ACTIVE USERS 3.1 ACTIVE USERS PER CONTINENT AND COUNTRY	3. USER ACTIVITY	
2. USER DOWNLOADS PROFILE 2.1 EFFECTIVE BANDWIDTH 3. COPERNICUS OPEN ACCESS HUB USER FOCUS 3.1 MONTHLY ACTIVE USERS 3.1 ACTIVE USERS PER CONTINENT AND COUNTRY	3.1 ACTIVE USERS	
3.1 MONTHLY ACTIVE USERS 3.1 ACTIVE USERS PER CONTINENT AND COUNTRY	3.2 USER DOWNLOADS PROFILE	
3.1 MONTHLY ACTIVE USERS 3.1 ACTIVE USERS PER CONTINENT AND COUNTRY	3.2.1 EFFECTIVE BANDWIDTH	
3.1 ACTIVE USERS PER CONTINENT AND COUNTRY	3.3 COPERNICUS OPEN ACCESS HUB USER FOCUS	
	3.3.1 MONTHLY ACTIVE USERS	
3.1 GEOGRAPHICAL AREAS OF INTEREST	3.3.1 ACTIVE USERS PER CONTINENT AND COUNTRY	
S. I GEOGRAFIICAE AREAS OF INTEREST	3.3.1 GEOGRAPHICAL AREAS OF INTEREST	
3.1 USERS PER DECLARED USAGE TYPE AND THEMATIC DOMAIN	3.3.1 USERS PER DECLARED USAGE TYPE AND THEMATIC DOMAIN	
. DATA DISSEMINATION PARTNERS	4.1 COLLABORATIVE GROUND SEGMENT AGREEMENTS	

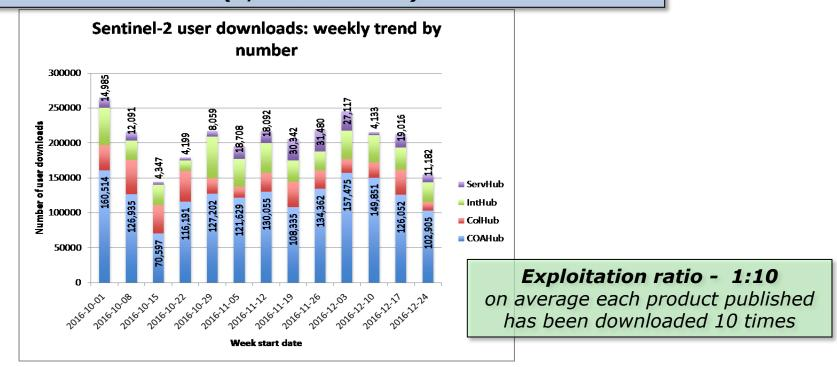
SERCO PUBLIC SERCO	3
4.2 INTERNATIONAL TECHNICAL ARRANGEMENTS	44
4.2.1 REDISTRIBUTION STATISTICS	44
4.3 COMMERCIAL REDISTRIBUTORS	46
4.3.1 SINERGISE	46
4.3.2 CLOUDFERRO	46
5. DATA ACCESS SYSTEM PERFORMANCE ANALYSIS	47
5.1 AVAILABILITY	47
5.1.1 COPERNICUS OPEN ACCESS HUB FOCUS	48
5.2 PUBLICATION TIMELINESS	50
5.2.1 PUBLICATION OF RETROSPECTIVELY PROCESSED PRODUCTS	52
5.3 HUB SOFTWARE IMPROVEMENTS	53
5.3.1 PUBLICATION PERFORMANCE	53
5.3.2 RESPONSE TIME	54
6. USER EXPERIENCES	55
6.1 USER FEEDBACK	55
6.1.1 COPERNICUS OPEN ACCESS HUB AND COPERNICUS SERVICES HUB USER FEEDBACK	55
6.1.2 COLLABORATIVE GROUND SEGMENT PARTNER FEEDBACK	55
6.2 BANDWIDTH ANALYSIS	58
7. OUTLOOK	59
7.1 SENTINEL-3A BEGINNINGS	59
7.2 SHORT TERM PLANNED DEVELOPMENT	60
7.2.1 SCALABILITY	60
7.2.1 SENTINEL DATA DASHBOARD	60
7.2.1 OPEN SOURCE RELEASE	60
7.3 2017 OUTLOOK	61
8. BIBLIOGRAPHY	62

https://sentinels.copernicus.eu/documents/247904/2955773/Sentinel-Data-Access-Annual-Report-2016

#### **Sentinel-2: Data Distribution Statistics**

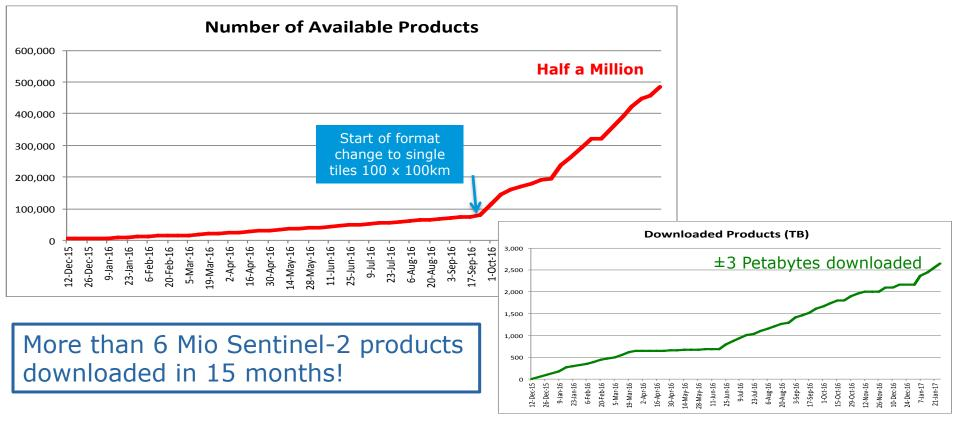


Approx. 2,7 million products were downloaded during Q4-2016 (1,75PB of data)



#### **Sentinel-2 Data Access (since Dec 2015)**







#### Ever increasing range of S2 Applications








Forests & Carbon, Vegetation monitoring



Agriculture, Fluorescence & biophysical parameters



Emergency management




European Land cover, human impact, high resolution layers



Global Land use & land cover

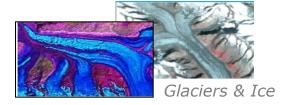









Regional to Urban Applications





Coastal zones/bathymetry



Geology & Geomorphology European Space Agency



























#### **Sentinel 2 products**



- → Level 1 C product status
  - > Fist products released on December 2015 (baseline 02.00)
    - Consolidation of processing chain => Baseline 02.04
  - Corrected some minor errors
    - Tile naming, detector footprint equators, physical gains metadata, clipping of reflectances at 1...
  - ) Improvements
    - Increased quantization depth, added meteorology auxiliary files
    - Improvement of geometric and radiometric calibration
    - Processing chain consolidation (robustness and processing time optimization)
  - Single tile products and short file names























#### **Sentinel 2 products**



- → Level 1 C product outlook
  - Short term: baseline 02.05 since end of April
    - correction of errors affecting auxiliary files and metadata
  - Medium term (~2018)
    - Geometric refinement: 3 m multi-temporal geolocation accuarcy
    - Improved DEM: better geolocation for mountainous areas
    - Masks in raster format
    - Under study: offset on reflectances















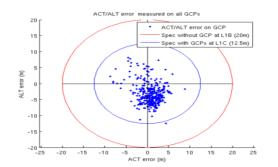


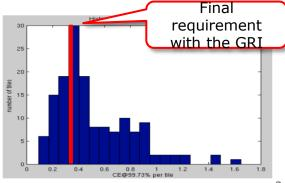




#### **Mission Performances**

- Absolute geolocation
  - CE 9.2 m at 95%, well below the mission specification without the GRI (20 m)
  - NB: the quality of the Digital Elevation Model can impact performance locally in mountainous areas
- Multi-temporal registration
  - The multi-temporal is the only mission requirement which is not yet met (as expected):
    - CE 1.12 pixels at 95%, vs. 0.3 pixel specified
  - The full performance will be reached after activation of the GRI
    - This has been verified on a few sample products during commissioning
- Multi-spectral registration
  - Performance below 0.3 pixels at 99% for all bands
  - This contributes to the quality of image composites (RGB)
  - Co-registration performance also depends on the quality of the DEM (dependent on the altitude of imaged objects)





24

### Sentinel 2 products



## → Level 2 A product

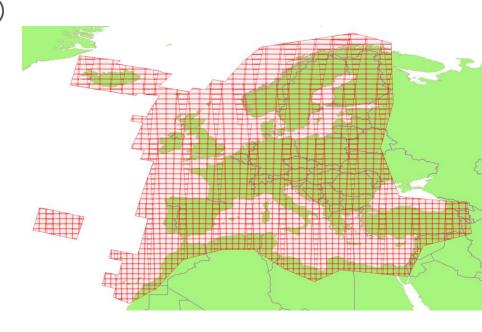
Characteristics	Current status
Definition	Bottom-of-Atmosphere reflectances
Projection	Same as L1C
Dissemination unit	Same as L1C
Production	User-side production with publicly available software Sen2cor
Preservation	N/A
Volume	~ 700 MB
Images format	JPEG 2000 15 bits integer with quantization value = 10000
Metadata	Same as L1C + Radiometric classification (cloud, cloud shadows, water, snow)
Auxiliary data	Same as L1C + Retrieved aerosol optical thickness and water vapour

\*

# L2A Production over Europe, open on COAHub since 2 May 2017



- The Sen2Cor processor (version 2.3.0) is generating bottom-of-atmosphere (BOA) reflectance products.
- It generates daily up to 300GB of L2A products (~600 Tiles per Day).
- L2A products are made available as from 02 May 2017 through <a href="http://scihub.esa.int">http://scihub.esa.int</a>
- Products granularity of L2A will be the same as L1C available on SciHub.



#### Next steps for S2 mission...



- Continue EDRS 'User Commissioning' for S2A (started)
- Jun 2017: start **Reprocessing** of data acquired during Sentinel-2A commissioning phase and entire Sentinel-2 archive into new tile format
- 14 Jun 2017: **Sentinel-2B 'First images' event** with celebration '60 years Rome Treaty'
- Sentinel-2B IOC finalisation **IOCR** on 15 June 2017, mission handover followed by ramp-up (IOCR+ 4 m), data release to be authorised @IOCR
- Jul 2017: Results of **Level-2A** feasibility study, objective to decide roadmap for systematic global L2A production
- Autumn: Sentinel-2B 'User Commissioning' EDRS
- 2018: Start of GRI-based production for S2A and S2B.
- 2018: Towards operational L2A processor for global production, tbc
- 2018: Usage of better DEM, tbc
- 2018: Start major reprocessing exercise of all S2A/S2B archived data with GRI and operational L2A processor (archive size ~5PB!).



